COUNTY OF MONTEREY ENVIRONMENTAL JUSTICE ELEMENT

COMMUNITY ADVISORY COMMITTEE MEETING #1 Note: Poll Questions are Closed

July 2023

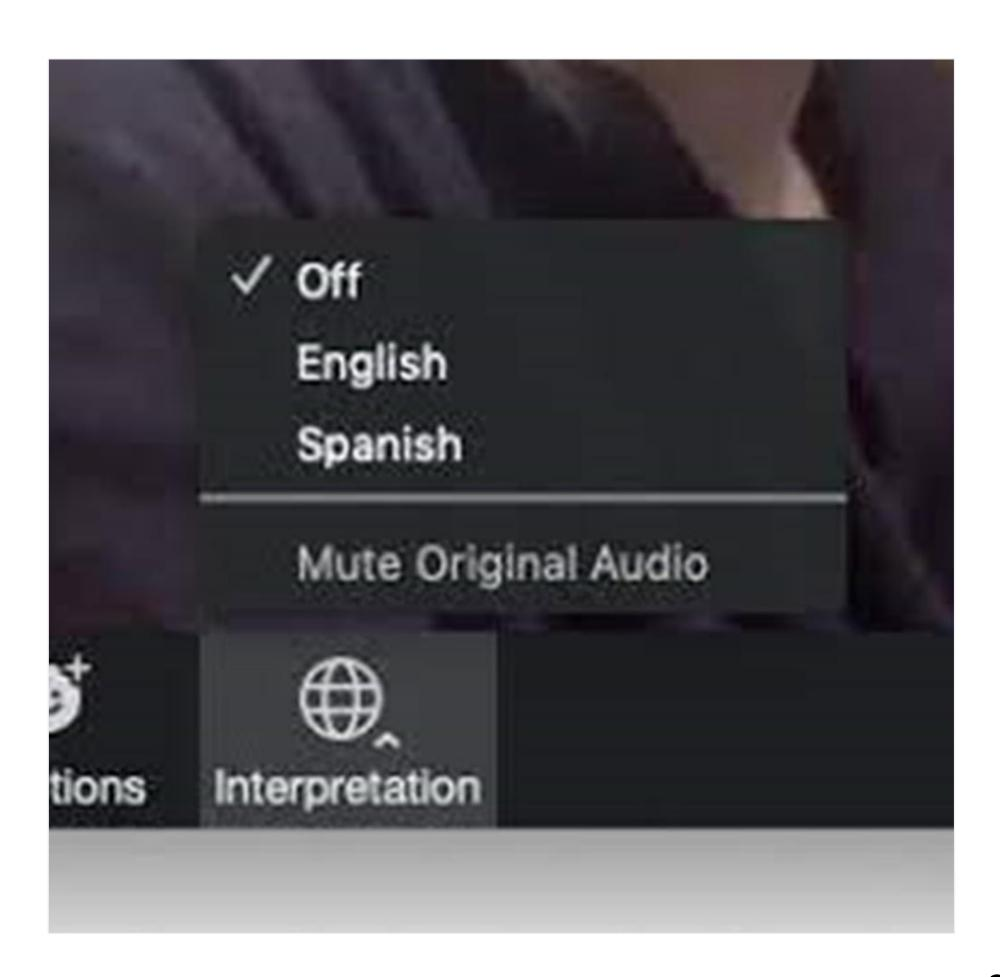






Interpretación en español

Para escuchar este taller en español, por favor haga clic en el botón "Interpretación" y seleccione "Español". De esta manera escuchara al intérprete.





PLANNING TEAM INTRODUCTIONS

PROJECT LEAD

Monterey County
Housing and
Community
Development
Department

PROJECT CONSULTANT

Harris & Associates

PROJECT STAKEHOLDERS

Community
Advisory
Committee

and

General Public

PROJECT REVIEW AND ADOPTION

Planning Commission

and

Board of Supervisors



AGENDA

- Introductions
- Environmental Justice
- Areas Affected
- Statutory Requirements
- Environmental Justice Element
- Committee Purpose and Roles
- Community Engagement
- Timeline/Next Steps






COMMUNITY-BASED ORGANIZATIONS/COMMUNITIES PARTICIPATING

COMMUNITY BASED ORGANIZATIONS

- ➤ North Monterey County League of United Latin American Citizens
- Southern Monterey County Rural Coalition
- ➢ Blue Zones Project Monterey County
- Gateway Center of Monterey County, Inc.
- Monterey County Food Bank
- Lideres Campesinas
- > ACTION Council

COMMUNITIES

- > Pajaro
- > San Ardo
- > Castroville
- > Moss Landing
- > San Lucas
- > Chualar
- > Boronda
- > Bradley
- > Pine Canyon
- > Lockwood
- > Las Lomas





What does environmental justice mean to you?



WHAT IS ENVIRONMENTAL JUSTICE?

Environmental Justice is defined in California Law as the fair treatment of people of all races, cultures, and incomes with respect to the development, adoption, implementation, and enforcement of environmental laws, regulations, and policies.

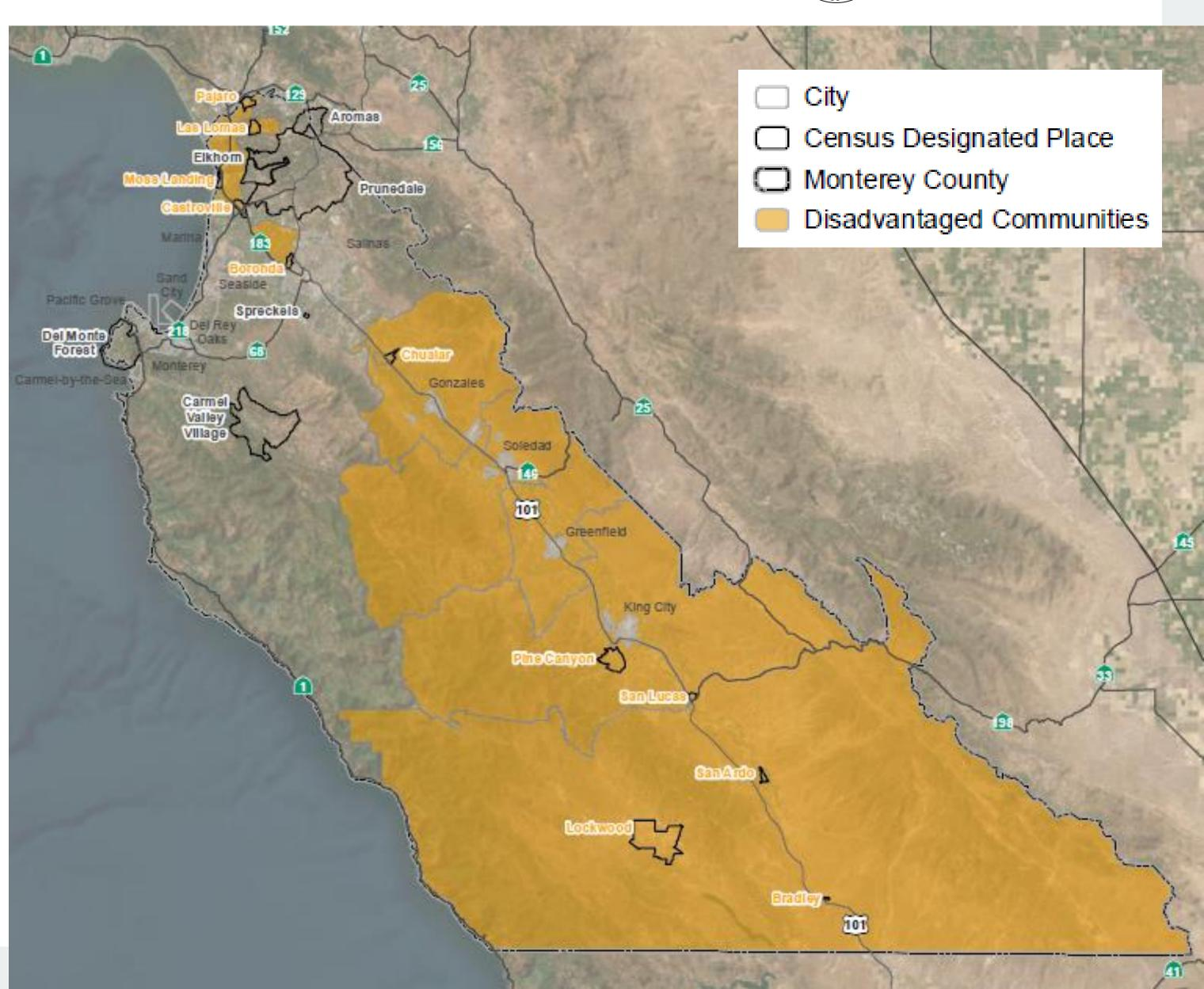


STATE DEFINED "DISADVANTAGED COMMUNITIES" IN MONTEREY COUNTY

34 census tracts including the following areas:

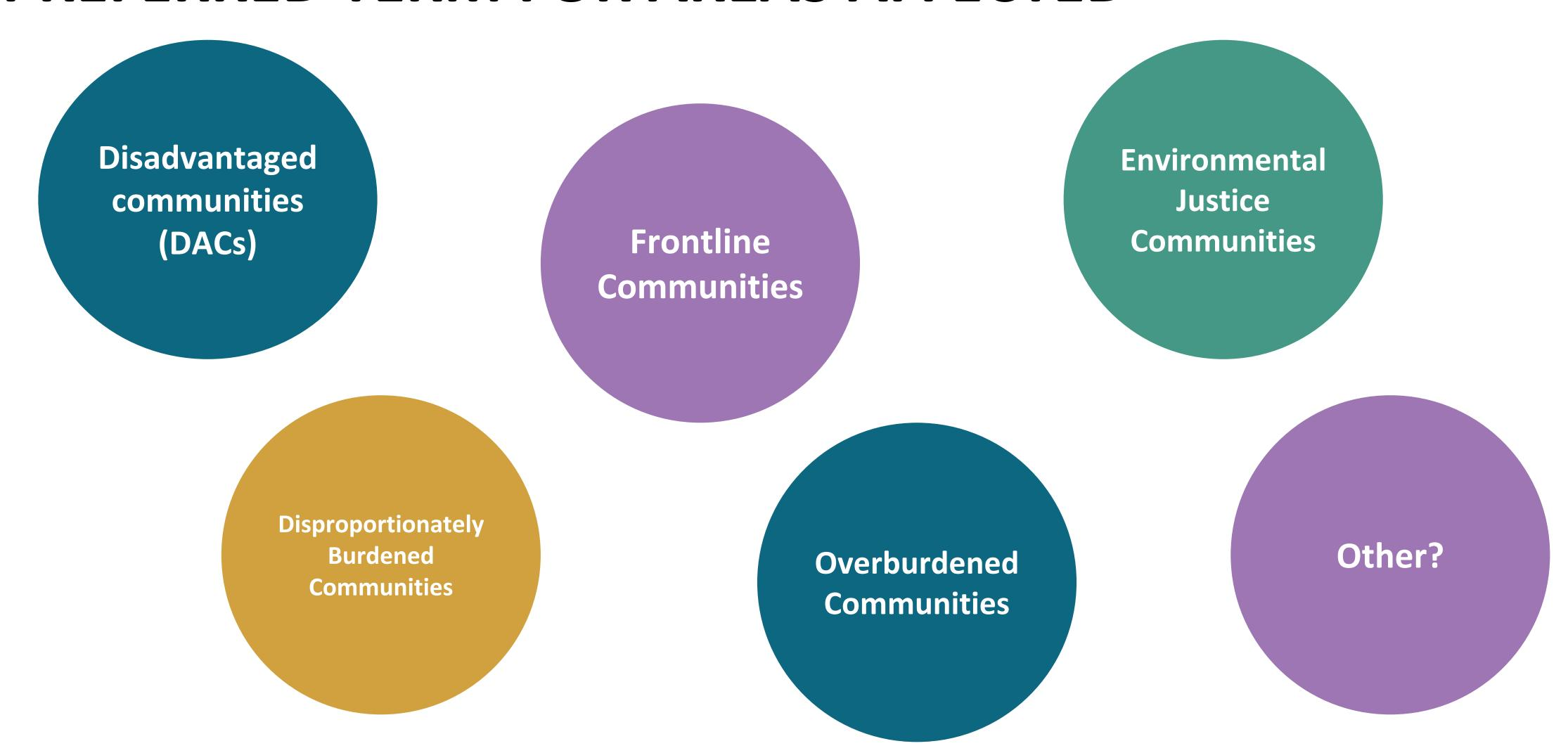
- Boronda
- Bradley
- Castroville
- Chualar
- Las Lomas
- Lockwood
- Moss Landing

- Pajaro
- Pine Canyon
- San Ardo
- San Lucas
- Other
 unincorporated
 county areas





PREFERRED TERM FOR AREAS AFFECTED

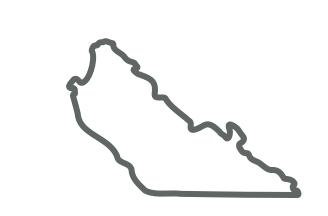




STATUTORY REQUIREMENTS

Senate Bill (SB) 1000 requires jurisdictions to identify DACs and incorporate environmental justice policies into the General Plan upon adoption of two or more Elements concurrently on or after January 1, 2018

SB 1000 has seven primary objectives



Prioritize the Needs of Our "Disadvantaged" Communities



Promote Civic Engagement





Promote Food Access



Promote Safe and Sanitary Housing








WHAT IS AN ENVIRONMENTAL JUSTICE ELEMENT?



Reduce unique or compounded health risks in DACs



Promote civic engagement in the public decision-making process



Prioritize
improvements and
programs in DACs



EXISTING CONDITIONS REPORT TOPIC AREAS



Pollution exposure



Access to public facilities and services



Access to healthy food



Access to physical activity and recreational opportunities



Access to safe and sanitary homes



Exposure to unique or compounded health risks (i.e., climate change)



PURPOSE AND INTENT OF THE EJCAC

Input on community engagement and the survey

Serve as liaisons between the Planning
Team and communities, provide ideas/
considerations for community engagement

Review results of the Existing Conditions
Report, provide input/local knowledge on
environmental justice in Monterey County

Input on the draft Environmental Justice goals and policies



ROLES AND EXPECTATIONS OF THE EJCAC:


Provide feedback and make recommendations on draft materials

Meet four times to identify and review existing conditions and feasible policy and/or strategy recommendations Provide feedback on objectives and policies and recommend additional policies and strategies that address inequities, if necessary

Liaise with community and/or organization members

Identify constraints to implement selected policies and strategies

May be removed from the EJCAC if disrupting the meeting



Please rank the topic areas that are required for Environmental Justice Element:



What other environmental justice topic areas should be addressed in the Element? (What is missing?)



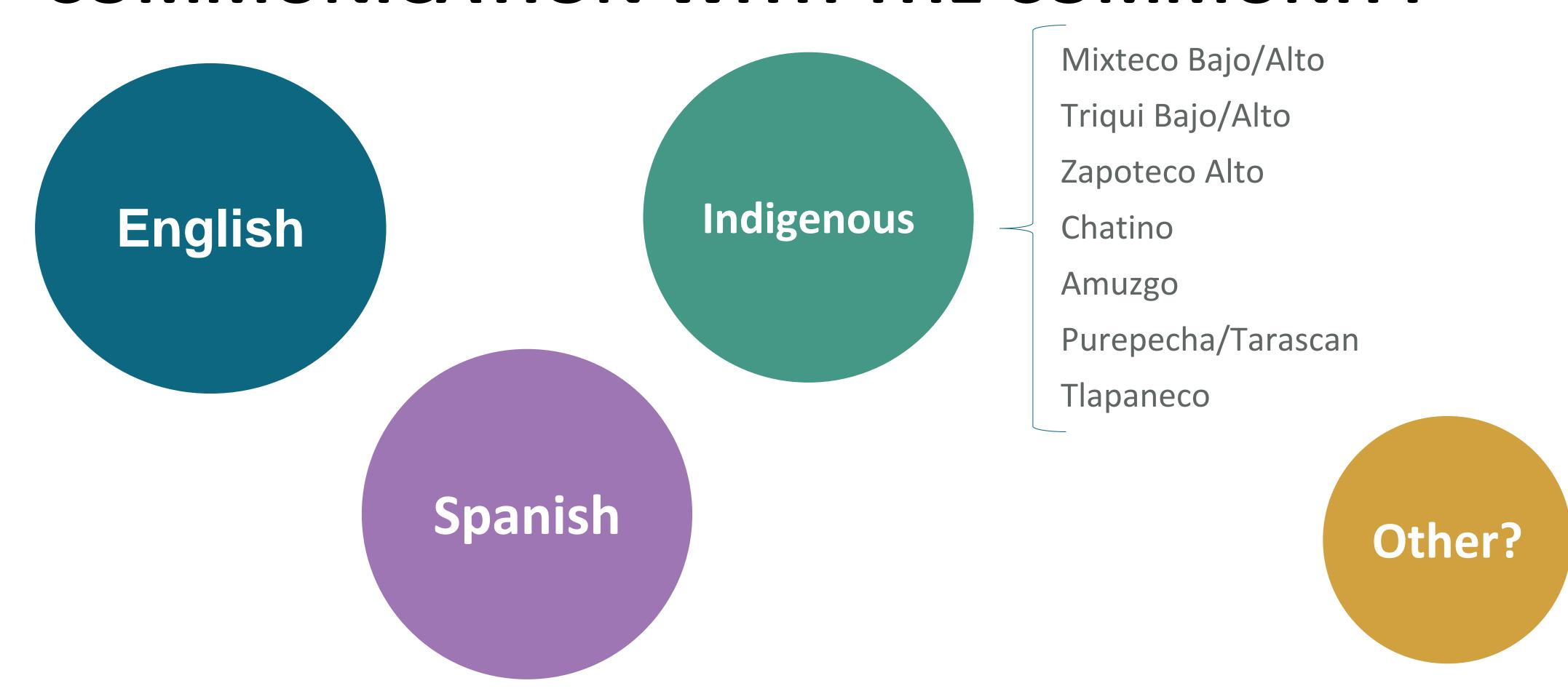
COMMUNITY ENGAGEMENT DISCUSSION



What term do you prefer to describe what the state defines as "disadvantaged communities" (DACs)?



COMMUNICATION WITH THE COMMUNITY





How can the County best engage community members who do not traditionally participate in planning processes?



How long did it take you to complete the survey (in minutes)?

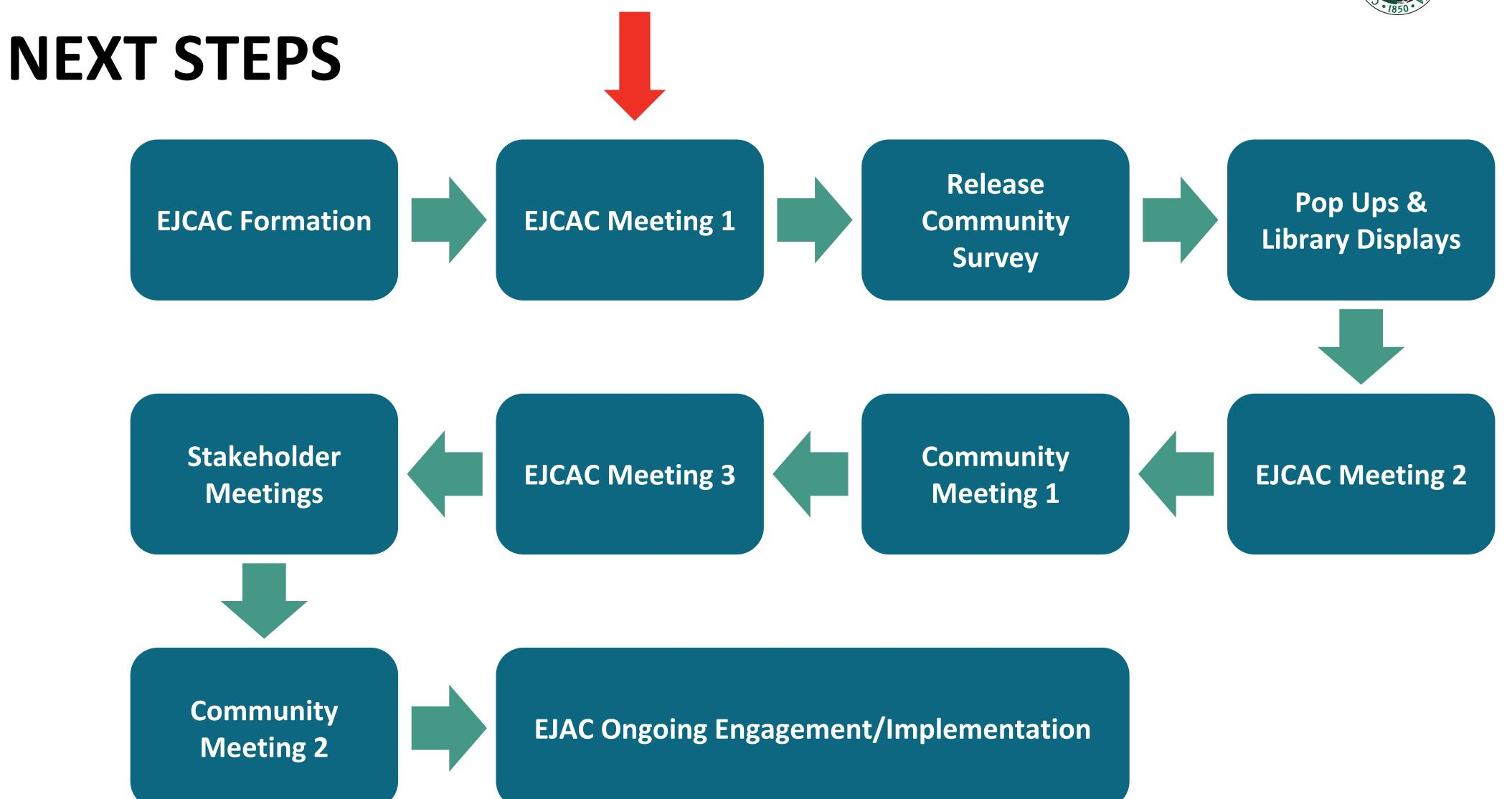


Overall, was the Community Survey easy to understand?



How could the survey be improved to make it more accessible to the community?







LEARN MORE AND STAY UPDATED

HOUSING AND COMMUNITY DEVELOPMENT **Development Services Planning Services Permit Center** GIS / Maps **About Us** Announcements **Current Planning Community Development Project & Program Housing Programs** Financing Housing Related Reports & Studies General Information Urban County - Community Development **Getting Started Housing Advisory Committee Block Grants** Affordable Housing Programs **Condition Compliance** Local Early Action Planning (LEAP) Grant Land Use Regulations **Housing Element** Local Housing Trust Fund Committees, Hearings & Agendas Inclusionary Housing Waitlist Sign up Permanent Local Housing Allocation (PLHA) Planning Grant Program **Advance Planning** Regional Early Action Planning Grant (REAP) Sustainable Agricultural Land Conservation Ordinances & Plans Under Development Program General Plan Elements Updates

https://www.co.monterey.ca.us/GeneralPlanUpdates

THANK YOU





Questions or Feedback?

County contact: Edgar Sanchez

Phone: (831) 783-7058

GeneralPlanUpdates@co.monterey.ca.us

Harris Contact: Sydnie Margallo

Sydnie.Margallo@weareharris.com