Documents, Plans, and Reports Cited (updated 12/05/08)

The following documents listed below can be accessed in one or more of the following ways (the specific availability of each document is noted in the citations below):

- a. In hard copy at the Front Counter of the Monterey County Planning Department, Salinas Permit Center, 168 W. Alisal St. 2nd Floor Salinas, CA 93901, (831) 755-5025;
- b. On CDROM at the Front Counter.
- c. At the California State University Monterey Bay Library (1 document only).
- d. On the Internet at the specified internet address noted for the citation below.

The Salinas Permit Center is open Monday through Friday, from 7:30 a.m. to 5:00 p.m.

For questions regarding these citations, or for assistance, please contact Carl Holm,

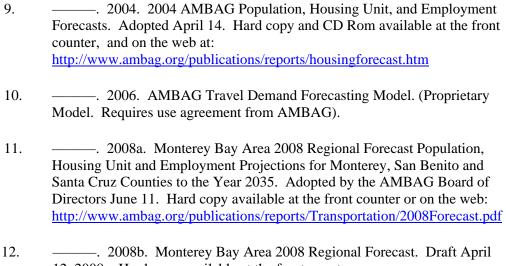
Deputy Director, RMA-Planning at holmcp@co.monterey.ca.us or 831-755-5103.

- Abell, R. A., D. M. Olson, E. Dinerstein, P. T. Hurley, J. T Diggs, W. Eichbaum, S. Walters, W. Wettengel, T. Allnut, C. J. Loucks, and P. Hedao. 2000. Freshwater ecoregions of North America: A conservation assessment. Washington D.C.: World Wildlife Fund and Island Press. Excerpts. Hard copy available at the front counter.
- 2. AirNav, LLC. 2008. Airport Information. Hard copy available at the front counter or on the web: http://www.airnav.com/airports
- 3. America's Byways. 2008a. National Scenic Byways Online. 2008a. *Route 1- Big Sur Coast Highway*. Last revised: 2007. Hard copy available at the front counter or on the web: http://www.byways.org/explore/byways/2301/
- 4. ——. 2008b. National Scenic Byways Online. 2008b. *Route 1- Big Sur Coast Highway- Maps & Directions*. Last revised: 2007. Hard copy available at the front counter or on the web: http://www.byways.org/explore/byways/2301/travel.html?map=571
- 5. Anderson, M. 2006. "Climate Change Impacts on Flood Management:, Chapter 6 in Progress on Incorporating Climate Change into Management of California's Water Resources 1st Progress Report. Contributors: Norman Miller, Ph.D., Lawrence Berkeley National Lab; Jim Goodridge, Brian Heiland, P.E., John King, P.E., Boone Lek, P.E., Steve Nemeth, P.E., Tawnly Pranger, P.E., Maurice Roos, P.E., and Matt Winston, California Department of Water Resources. California Department of Water Resources, Division of Flood Management, Hydrology Branch, Sacramento. July. Hard copy (Chapter 6 only) available at the front counter or on the web (Go to Chapter 6):

 http://baydeltaoffice.water.ca.gov/climatechange/DWRClimateChangeJuly06
- 6. Applied Survey Research. 2001. Farmworker Housing and Health Assessment Study of the Salinas and Pajaro Valleys. June. CD ROM
- 7. Association of Monterey Bay Area Governments (AMBAG). 1997. 1995 Monterey Peninsula Airport Passenger Survey. January 8. Hard copy available at the front counter.
- 8. ——. 1999. Pajaro Watershed Water Quality Management Plan. June 1999. Marina, CA. CD ROM available at the front counter.

.pdf

available at the front counter.



- 12, 2008. Hard copy available at the front counter.
- 13. ———. 2008c. Draft Revision 2—Regional Housing Needs Allocation Plan. January 17, 2008. Hard copy available at the front counter.
- 14. Bay Area Economics (BAE). 2006. Analysis of Monterey County General Plans & Quality of Life Initiative. February. Hard copy available at the front counter.
- 15. Behl, R. 1998. Monterey Formation. Hard copy available at the front counter or on the web: http://sies.natsci.csulb.edu/rbehl/Mont.htm
- Brennan, Janet. 2003. Supervising Air Quality Planner. Monterey Bay 16. Unified Air Pollution Control District. Telephone conversation with Shannon Hatcher. April 4, 2003. Hard copy available at the front counter.
- 17. Breschini, G. S., T. Haversat, and R. P. Hampson. 1983. A Cultural Resources Overview of the Coast and Coast-Valley Study Areas. Salinas, CA. Excerpts. Hard copy available at the front counter.
- Bryan Mori Biological Consulting Services. 2000. San Joaquin Kit Fox 18. Early Evaluation. Tavernetti Subdivision, Monterey County. Prepared for Denise Duffy & Associates in Draft Environmental Impact Report for the Tavernetti Residential Subdivision, County of Monterey, September 11, 2001. Hard copy available at the front counter.

- 19. Calflora. 2008. Online search for Monterey County. Hard copy (Summary Page only showing more than 3,000 plant species in Monterey Count.) or on the web: http://www.calflora.org. Originally Accessed: January 2008.
- 20. California Air Resources Board (CARB). 2007a. Early Actions to Mitigate Climate Change in California, April 20. Hard copy available at the front counter or on the web:

 http://www.arb.ca.gov/cc/ccea/meetings/042307workshop/early_action_report.pdf
- 21. ——. 2007b. Expanded List of Early Actions to Reduce Greenhouse Gas Emissions in California, Recommended for Board Consideration. October. Available on the web:

 http://www.arb.ca.gov/cc/ccea/meetings/ea_final_report.pdf
- 22. . 2007c. Draft California Greenhouse Gas Inventory (millions of metric tonnes of CO₂ equivalent)—By IPCC Category. Last updated November 19, 2007. Hard copy available at the front counter.
- 23. ——. 2008. Regulation for In-Use Off-Road Diesel Vehicles. Hard copy available at the front counter or on the web: http://www.arb.ca.gov/regact/2007/ordiesl07/frooal.pdf
- 24. _____. 2008a. Climate Change Draft Scoping Plan: a Framework for Change. Discussion Draft Pursuant to AB 32 California Global Warming Solutions Act of 2006. June 2008. Hard copy available at the front counter or on the web: http://www.arb.ca.gov/cc/scopingplan/meetings/062608/sp_08-6-4pres.pdf
- 25. ——. 2008b. Addendum to February 25 Technical Assessment:
 Comparison of Greenhouse Gas Reductions for the United States and Canada
 Under ARB GHG Regulations and Proposed Federal 2011 2015 Model
 Year fuel Economy Standards, May 8. Hard copy available at the front
 counter or on the web: www.climatechange.ca.gov/publications/arb/ARB-1000-2008-012/ARB-1000-2008-012-ADD.PDF
- 26. . 2008c. Draft Local Government Operations Protocol. June 19. Hard copy available at the front counter or on the web:

 http://www.counties.org/images/users/1/Climate%20Change%20-%20Draft_lgo_protocol_2008-06-19%20(2).pdf

- 27. California American Water. 2005. Proponent's Environmental Assessment for Coastal Water Project—Proceeding A.04-09-019. Monterey, California. July 14, 2005. CD ROM available at the front counter.
- 28. California Climate Action Registry (CCAR), General Climate Action Registry General Reporting Protocol (GRP): Reporting Entity-Wide Greenhouse Gas Emissions, Version 3.0. April 2008. CD ROM available at the front counter or on the web:

 http://www.climateregistry.org/resources/docs/protocols/grp/GRP_V3_April_2008_FINAL.pdf
- 29. California Climate Change Center (CCCC). 2006. Scenarios of Climate change in California: an Overview. CEC-500-2005-186-SF. February. CD ROM available at the front counter or on the web:

 http://www.energy.ca.gov/2005publications/CEC-500-2005-186/CEC-500-2005-186-SF.PDF
- 30. California Department of Conservation (CDOC). 1984 to 2006a. Farmland Mapping and Monitoring Program. GIS Data for farmland maps from 1984 to 2006. Available on the web:

 http://redirect.conservation.ca.gov/DLRP/fmmp/product_page.asp. Query for "Monterey County". Open GIS data for 1984 to 2006. Data files for each year are labeled for Monterey and are shapefiles for use in GIS. Methodology for calculation of habitat conversion acreages using FMMP GIS data is explained on page 4.9-47 on the DEIR.
- 31. ——. 1984 to 2006b. Farmland Mapping and Monitoring Program.

 Monterey County Historic Land Use Conversion. 1984 to 2006. Hard copy (Summary sheet only) available at the front counter.
- 32. ——. 1992 to 2006. Farmland Mapping and Monitoring Program. Monterey County Important Farmland Data Availability. Land Use Conversion Tables: 1992–1994, 1994–1996, 1996–1998, 1998–2000, 2000–2002, and 2002–2004, 2004-2006. Hard copy (tables) available at the front counter.
- 33. _____. 1994. A Guide to the Farmland Mapping and Monitoring Program. Hard copy available at the front counter or on the web:

 http://www.conservation.ca.gov/dlrp/fmmp/Documents/fmmp_guide_2004.pg

 df
- 34. ——. 2008. Williamson Act Reports and Statistics. Available under "Total Enrollment: 1991–2007, by County." Hard copy available at the front

counter or on the web: http://www.conservation.ca.gov/dlrp/lca/stats_reports/Pages/Index.aspx

- 35. California Department of Conservation, Division of Mines and Geology (CDMG) (now referred to as the California Geological Survey). 1973. The Mineral Economics of the Carbonate Rocks: Limestone and Dolomite Resources of California, Bulletin 194, by O. E. Bowen, C. H. Gray, Jr., and J. R. Evans. CD ROM available at the front counter.
- 36. ——. 1999. Guidelines for Classification and Designation of Mineral Lands, Special Publication 51. Hard copy available at the front counter.
- 37. California Department of Conservation, Office of Mine Reclamation (OMR). 2008. AB 3098 Mine Reclamation List. Hard copy available at the front counter or on the web:

 http://www.conservation.ca.gov/omr/ab_3098_list/Pages/current_list.aspx
- 38. California Department of Finance (CDOF). 2007a. E-5 City/County Population and Housing Estimates, 1/1/2005. May 2005. Hard copy available at the front counter.
- 39. ——. 2007b. Population Projections by Race/Ethnicity for California and its Counties 2000–2050. Hard copy available at the front counter.
- 40. ——. 2007c. E-2. California County Population Estimates and Components of Change by Year- July 1 2000-2007. Last revised: December 2007. Hard copy available at the front counter.
- California Department of Fish and Game (CDFG). 2005. Habitat Classification Rules. California Wildlife Habitat Relationship System. California Interagency Wildlife Task Group. April. Hard copy available at the front counter.
- 42. ——. 2006. Species of Special Concern. Hard copy of Face Page available at front counter or on the web at:

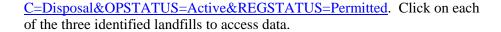
 http://www.dfg.ca.gov/wildlife/species/ssc/. Click on "Mammal", "Bird", "Reptiles", "Amphibians", and "Fishes" to access lists of species of special concern. Accessed for EIR in 2006.
- 43. ——. 2007. Vegetation Classification and Mapping Program. List of California Vegetation Alliances, October 22. Hard copy available at the front counter.

- 44. California Department of Food and Agriculture (CDFA). *California Agricultural Resource Directory 2007*. Sacramento, CA. Hard copy available at the front counter or on the web: http://www.cdfa.ca.gov/Statistics.html
- 45. California Department of Toxic Substances Control (DTSC). 2008. EnviroStor Database. Hard copy (based on 08/07/08 search) available at the front counter or on the web: http://www.envirostor.dtsc.ca.gov/public
- 46. California Department of Parks and Recreation (CDPR). 2006. The California State Park System Statistical Report: 2005/06 Fiscal Year. Memorandum. State of California The Resources Agency. November. Hard copy available at the front counter, on CD ROM, or on the web: http://www.parks.ca.gov/pages/795/files/05-06%20statistical%20report%20webpage%20final%20adj.pdf
- 47. California Department of Transportation (Caltrans). 1998. Technical noise supplement. Sacramento, CA. CD ROM available at the front counter or on the web: http://www.dot.ca.gov/hq/env/noise/pub/tens_complete.pdf
- 48. ——. 2002. Statewide Transit-Oriented Development Study: Factor for Success in California. Executive Summary. Hard copy available at the front counter.
- 49. ——. 2006. 2006 Annual Average Daily Truck Volumes on California State Highways. Hard copy available at the front counter.
- 50. ——. 2007. The California Scenic Highway Program. Hard copy available at the front counter.
- 51. ——. 2008a. Excerpt From: Historic Resource Evaluation Report on the Rock Retaining Walls, Parapets, Culvert Headwalls and Drinking Fountains along the Carmel to San Simeon Highway. Robert C. Pavlik. Caltrans. November 1996. Hard copy available at the front counter or on the web: http://www.dot.ca.gov/dist05/projects/bigsur/pdfs/chmp_hist.pdf
- 52. ——. 2008b. California Scenic Highway Program. Eligible (E) and Officially Designated (OD) Routes. Last revised: May 19, 2008. Hard copy available at the front counter. Based on March 11, 2008 list.
- 53. California Department of Water Resources (DWR). 1994. *California Water Plan Update*, *Volumes 1 and 2*, Bulletin 160-93, October 1994. Available on the web: http://www.waterplan.water.ca.gov/previous/b160-93/TOC.cfm

- 54. ——. 2004. California's Groundwater—Bulletin 118. Individual Basin Descriptions, for Salinas Valley Groundwater Basin (180/400 Foot Aquifer, Upper Valley Aquifer Subbasin, Forebay Aquifer Subbasin,East Side Aquifer Subbasin, Corral del Tierra Area Subbasin., Seaside Area Subbasin); Carmel Valley Groundwater Basin. Last Updated: February 27, 2004. Hard copy available at the front counter or on the web:

 http://www.groundwater.water.ca.gov/bulletin118/basin_desc/basins_m-r.cfm#gwb27htm
- 55. ——. 2005. California Water Plan Update 2005: A Framework for Action. Bulletin 160-05. December. Available on the web: http://www.waterplan.water.ca.gov/previous/cwpu2005/index.cfm. See Volume 3, Chapter 4 (Central Coast).
- 56. ——. 2006. Progress on Incorporating Climate Change into Management of California's Water Resources. Technical Memorandum Report. Sacramento, California. July 2006. CD ROM available at the front counter or on the web:
 http://baydeltaoffice.water.ca.gov/climatechange/DWRClimateChangeJuly06.pdf
- 57. California Energy Commission (CEC). 2005. Global Climate Change: In Support of the 2005 Integrated Energy Policy Report. (CEC-600-2005-007.) June. Hard copy available at the front counter.
- 58. ——. 2006. Inventory of California Greenhouse Gas Emissions and Sinks: 1990 to 2004. (Staff Final Report). Publication CEC-600-2006-013-SF. December. Hard copy available at the front counter.
- 59. California Environmental Protection Agency (CALEPA), State Water Resources Control Board, Water Quality. 2006. National Pollutant Discharge Elimination System (NPDES). Available on the web: http://www.waterboards.ca.gov/npdes
- 60. California Geological Survey (CGS). 1987. Mineral Land Classification: Aggregate Materials in the Monterey Bay Production-Consumption Region [Monterey, San Benito, San Mateo, Santa Clara, and Santa Cruz Counties, California]. Excerpt. Hard copy available at the front counter.
- 61. California Integrated Waste Management Board (CIWMB). 2008a. Solid Waste Information System (SWIS). Hard copy available at the front counter or on the web:

 http://www.ciwmb.ca.gov/SWIS/SearchList/List?COUNTY=Monterey&FA



- 62. ——. 2008b. California Integrated Waste Management Board.
 Countywide, Regionwide, and Statewide Jurisdiction Progress Report. Hard copy available at the front counter or on the web:
 http://www.ciwmb.ca.gov/LGTools/mars/JurDrSta.asp
- 63. California Native Plant Society (CNPS). 2001. *Inventory of Rare and Endangered Plants in California*. August. Available at CSUMB Library. Location: Reference. Call Number Qk86.U6 I58 2001
- 64. ——. 2008. Inventory of Rare and Endangered Plants of California online edition records search for Monterey County. Available on web: <a href="http://cnps.web.aplus.net/cgi-bin/inv/inventory.cgi/Search?f%3A1=COUNTIES&e%3A1=%3D%7E+m%2Fx%2F&v%3A1=MNT&f%3A2=CNPS_LIST&e%3A2=%3D%7E+m%2Fx%2F&f%3A8=FED_STAT&e%3A8=%3D%7E+m%2Fx%2F&f%3A9=ST_ATE_STAT&e%3A9=%3D%7E+m%2Fx%2F&f%3A3=BLOOMING&e%3A3=%3D%7E+m%2Fx%2F&f%3A4=ELEV_HIGH&e%3A4=%3E%3D+x&v%3A4=&f%3A5=ELEV_LOW&e%3A5=%3C%3D+x&v%3A5=&f%3A6=NATCOMS&e%3A6=%3D%7E+m%2Fx%2F&multi=1&f%3A7=QUADS_123&e%3A7=%3D%7E+m%2Fx%2F&nine_quads=1&whichcode=dwr&v7=&v7a=&grouping=and&sort=DEFAULT&format=DEFAULT&frames=NONE&max=50&cb=1
- 65. California Natural Diversity Database (CNDDB). 2007/2008. Search for Monterey County conducted January 2008 based on late 2007 CNDDB file. January 2008 list not located but new list run in November 2008 to provide counter copy. Hard copy available at the front counter.
- 66. California Public Utilities Commission. (SPUC) 2008. CalAm Coastal Water Project EIR information page. Accessed: August 22, 2008. Available on the web: http://www.cwp-eir.com/index.html
- 67. California State Water Resources Control Board. 2006. 2006 CWA Section 303(d) List of Water Quality Limited Segments. Hard copy available at the front counter.
- 68. ——. 2008. Notice of Draft Cease and Desist Order Regarding the Continued Unauthorized Diversion of Water from the Carmel River in Monterey County. Accessed: August 13, 2008. Issued: January 25, 2008.

- Hard copy available at the front counter or on the web: http://www/waterrights.ca.gov/Hearings/docs/caw/cdofinaldraft.pdf
- 69. California Wilderness Coalition. 2001. California Missing Linkages Conference. (Excerpts for Central Coast). Hard copy available at the front counter
- 70. Central Coast Regional Water Quality Control Board. 2007. Regulation of Surface Water Discharges from Abandoned Mines. August 2007. Hard copy available at the front counter. Accessed: July 16, 2008.
- 71. City of Salinas. 2003. A *Vision Plan for Carr Lake Regional Park.* 606 Studio, Department of Landscape Architecture, California Polytechnic University, Pomona. June 2003. Hard copy available at the front counter.
- 72. Cypress Environmental and Land Use Planning and Inland Engineers, Inc. 2006. Revised Draft Report, Municipal Services Review for the North County Area of Monterey County. Prepared for LAFCO of Monterey County. October 2005 (February 2006 revisions of Pajaro/Sunny Mesa Community Services District and Pajaro Valley Water Management Agency chapters). CD ROM available at the front counter.
- 73. Dettinger, Michael. 2007. California Flood Risks in a Changing Climate. U.S. Geological Survey/Scripps Inst Oceanography, La Jolla, CA. Hard copy available at the front counter or on the web:

 http://www.climatechange.ca.gov/events/2007_conference/presentations/2007-09-11/2007-09-11_DETTINGER_MICHAEL.PDF
- 74. Dutton. 2007. California adopted legislation on climate change. Hard copy available at the front counter or on the web:

 http://www.climatechange.ca.gov/publications/legislation/SB_97_bill_20070
 824 chaptered.pdf
- 75. Dyer, A. R., H. C. Fossum, and J. W. Menke. 1996. Emergence and survival of *Nassella pulchra* in a California grassland. *Madrono* 43(2): 316–333. (Note: Abstract Only. Hard copy available at the front counter or on the web:

 http://ecorestoration.montana.edu/rangeland/bibliography/details.asp?offset=840&ID=297
- 76. Ed-Data. 2008. Website. Available on the web: http://www.ed-data.k12.ca.us/Navigation/fsTwoPanel.asp?bottom=%2Fprofile%2Easp%3Flevel%3D05%26reportNumber%3D16. Then navigate to school district data

- to find the data used in Tables 4.11-2 and 4.11-3 on pages 4.11-3 and 4.11-4 in the DEIR.
- 77. EMC Planning Group (EMC). 2005. Rancho Roberto Subdivision Final Environmental Impact Report. Prepared for the Monterey County Planning and Building Inspection Department. Monterey, California. January 3, 2005. Hard copy (pages relied upon) available at the front counter or on the web: http://www.co.monterey.ca.us/planning/docs/eirs/roberto/rr_DEIR.htm
- 78. Encarta Online Encyclopedia. 2008. Subject: "Wine." Hard copy available at the front counter or on the web:

 http://encarta.msn.com/text_761576868 1/Wine.html
- 80. Federal Highway Administration (FHWA). 1988. *Visual impact assessment for highway projects*. (FHWA-HI-88-054.) USDOT (US Department of Transportation). CD ROM available at the front counter.
- 81. ——. 1995. *National Scenic Byways Program, Interim Policy*. (FHWA Docket No. 95-15.) USDOT (US Department of Transportation), May 18. Hard copy available at the front counter.
- 82. ——. 2002. Traffic Noise Model. Licensed model only available with purchase of license. Information on model available on the web: http://www.fhwa.dot.gov/environment/noise/tnm/index.htm
- 83. Federal Transit Administration (FTA). 2006. *Transit noise and vibration impact assessment*. Washington, D.C. CD Rom available at the front counter.
- 84. Fort Ord Reuse Authority (FORA). 1997. Fort Ord Reuse Plan and Final Environmental Impact Report. CD ROM available at the front counter or on the web: http://www.basereuse.org/reuseplan/ReusePln/RPMain.htm

- 85. Geosyntec Consultants. 2007. El Toro Groundwater Study. Prepared for: Monterey County Resource Management Agency. Salinas, CA. July. CD ROM available at the front counter or on the web: http://www.mcwra.co.monterey.ca.us/Agency_data/Hydrogeologic%20Reports/El%20Toro%20GW%20Study/El%20Toro%20GW%20Study.htm
- 86. Geyer, B. 2008. Personal Communication with Bob Geyer, Assistant Director of Public Works and Utilities. City of Watsonville, Watsonville, CA. August 11, 2008—Telephone. "Personal communication" Telephone conversation dated August 11, 2008. Hard copy available at the front counter.
- 87. Grossman, D. H., D. Faber-Langendoen, A. S. Weakley, M. Anderson, P. Bourgeron, R. Crawford, K. Goodin, S. Landaal, K. Metzler, K. D. Patterson, M. Pyne, M. Reid, and L. Sneddon. 1998. *International classification of ecological communities: terrestrial vegetation of the United States. Volume I. The National Vegetation Classification System: development, status, and applications.* The Nature Conservancy, Arlington, VA. CD ROM available at the front counter or on the web:: http://www.natureserve.org/library/vol1.pdf
- 88. Hay, K. 1991. Greenways and Biodiversity. Pages 162–175 in W. E. Hudson (ed.), *Landscape linkages and biodiversity*. Washington D.C.: Island Press. Hard copy available at the front counter.
- 89. Heady, H. F., T. C. Foin, M. M. Hektner and others. 1977. Coastal prairie and northern coastal scrub. Pages 733–760 in M. G. Barbour and J. Major (eds.), *Terrestrial vegetation of California*. New York: John Wiley and Sons. Hard copy available at the front counter.
- 90. Hester, Thomas R. 1978. Esselen. Pages 486–499, in R. F. Heizer (ed.), Handbook of North American Indians, Vol. 8: California. Smithsonian Institute. Excerpts. Hard copy available at the front counter.
- 91. Hill, P. T. 2006. California Builder and Engineer. Aggregates in California, 2006. Hard copy available at the front counter or on the web: http://www.acppubs.com/article/CA6350000.html
- 92. Intergovernmental Panel on Climate Change (IPCC). 2007a. Climate Change 2007: The Physical Science Basis, Summary for Policy Makers. (Working Group 1 Fourth Assessment Report.) February. Hard copy available at the front counter or on the web:

 http://www.ipcc.ch/pdf/assessment-report/ar4/wg1/ar4-wg1-spm.pdf

- 93. ——. 2007b. Climate Change 2007: Mitigation. Contribution of Working Group III to the Fourth Assessment Report of the Intergovernmental Panel on Climate Change [B. Metz, O. R. Davidson, P. R. Bosch, R. Dave, L. A. Meyer (eds)], Cambridge University Press, Cambridge, United Kingdom and New York, NY, USA. Available on the web: http://www.ipcc.ch/ipccreports/ar4-wg3.htm
- 94. Jennings, M. R., and M. P. Hayes. 1994. Amphibian and reptile species of special concern in California. Final Report to the California Department of Fish and Game, Inland Fisheries Division, Rancho Cordova, CA. 225 pp. CD ROM available at the front counter or on the web: http://www.dfg.ca.gov/habcon/info/herp_ssc.pdf
- 95. Jones & Stokes Associates, Inc. 1998. Draft Supplemental Environmental Impact Report for the Carmel River Dam and Reservoir Project. Copies of the two-volume SEIR for the reservoir project are available at area libraries and at the MPWMD office for review during business hours. Copies have also been distributed to regulatory agencies and local public interest groups. Available on the web:

 http://www.mpwmd.dst.ca.us/seir/
- 96. Jones & Stokes Associates, Inc. 2006. Executive Summary of the Draft Environmental Impact Report/Environmental Assessment for the Monterey Peninsula Water Management District Phase 1 Aquifer Storage and Recovery Project. Prepared for the Monterey Peninsula Water Management District. Hard copy available at the front counter or on the web:

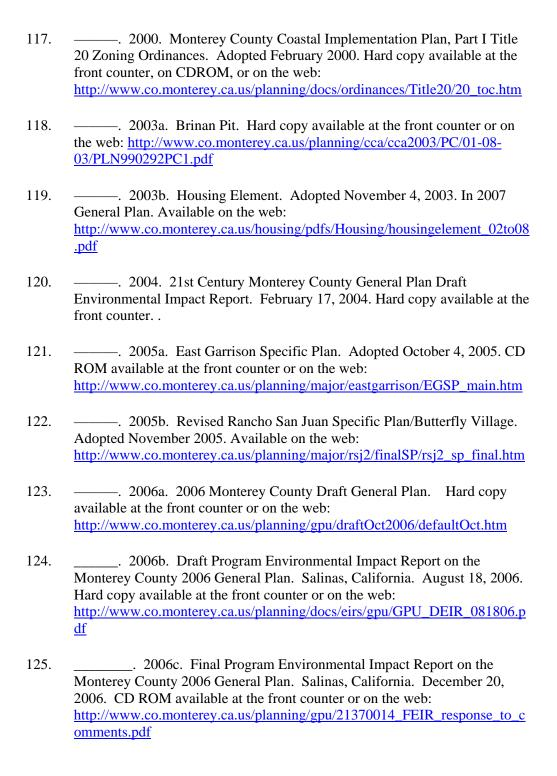
 http://www.mpwmd.dst.ca.us/asr/Executive%20Summary%20and%20Table%20ES-1.pdf
- 97. Jones, G. R., J. Jones, B. A. Gray, B. Parker, J. C. Coe, J. B. Burnham, and N. M. Geitner. 1975. A method for the quantification of aesthetic values for environmental decision making. *Nuclear Technology* 25(4): 682–713. Hard copy available at the front counter.
- 98. Kimley-Horn & Associates, Inc. 2008a. Traffic Data for the Draft 2007 Monterey County General Plan. Available in Appendix C of the Draft EIR for the Draft 2007 General Plan Draft EIR. Hard Copy also available at the front counter.
- 99. ______. 2008b. Housing, Population, Employment Assumptions VMT and Daily Hours of Travel for Traffic Scenarios, 2007 Monterey County General Plan. Hard copy available at the front counter.

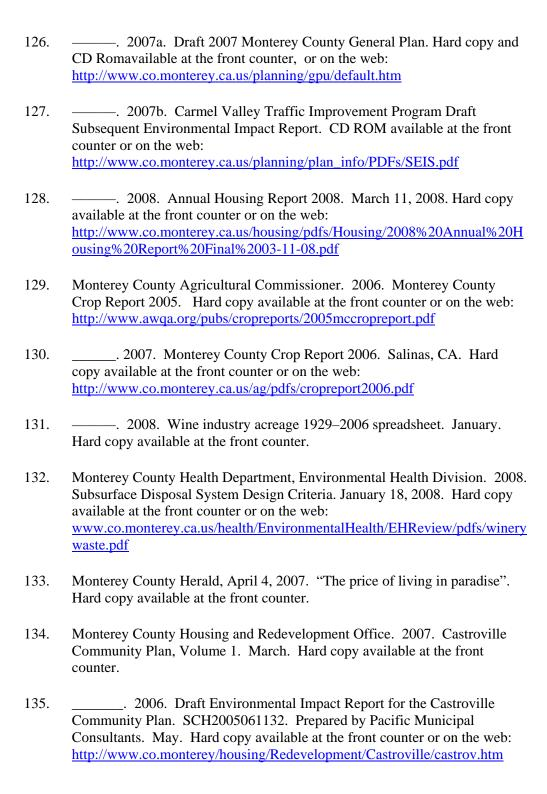
- 100. Local Agency Formation Commission (LAFCO) of Monterey County. 2006. Final Municipal Services Review for the North County Area of Monterey County. February 1 Hard copy available at the front counter or on the web: http://www.co.monterey.ca.us/lafco/MSR/North%20County%20MSR/FinalNCMSR 022006.pdf
- 101. Marina Coast Water District (MCWD). 2005. Urban Water Management Plan. Prepared by Byron Buck and Associates. CD ROM available at the front counter or on the web: www.mcwd.org/docs/engr/uwmp_final_12-27-05.pdf
- 102. ——. 2008. MCWD Seawater Facility Website. Hard copy available at the front counter or on the web: http://www.mcwd.org/desal.html
- 103. Mayer K. E. and Laudenslayer W.F. (eds). 1988. A Guide to Wildlife Habitats of California. California Department of Forestry and Fire Protection. Sacramento, CA. Available on the web: http://www.dfg.ca.gov/biogeodata/cwhr/wildlife_habitats.asp
- 104. Michael Brandman Associates. 2004. Draft Subsequent Environmental Impact Report, East Garrison Specific Plan. State Clearinghouse Number 2003081086. PLN030204. Prepared for Monterey County Planning and Building Inspection Department. September. CD ROM available at the front counter or on the web:

 http://www.co.monterey.ca.us/planning/major/eastgarrison/eg_main.htm
- 105. Monterey Airport District. June 2008. A Special Presentation to the Regional Airport Planning Committee. Hard copy available at the front counter or on the web:
 http://www.co.monterey.ca.us/planning/gpu/2007 GPU DEIR Sept 2008/T ext/References/n/RAPC Presentation 6-27-08.pdf
- 106. Monterey Bay National Marine Sanctuary (MBNMS). 2006. Water Quality Management Program for the MBNMS. Hard copy available at the front counter or on the web:

 http://www.montereybay.noaa.gov/resourcepro/water-pro.html
- 107. Monterey Bay Unified Air Pollution Control District (MBUAPCD). 2008a. CEQA Air Quality Guidelines. Prepared by MBUAPCD. Adopted October 1995. Revised Feb 1997, Dec 1999, Sept 2000, Sept 2002, June 2004, and February 2008. Monterey, California. February 2008. CD ROM available at the front counter or on the web: http://www.mbuapcd.org/index.cfm/Cat/66.htm







- 136. Monterey County Resource Conservation District (MCRCD). 2008. Salinas Valley Watershed Permit Coordination Program. Hard copy available at the front counter or on the web:

 http://www.rcdmonterey.org/Growers_Ranchers_Landowners/permit_services.html
- 137. Monterey County Sheriff's Office. 2008. Sheriff's Patrol Division. Hard copy available at the front counter or on the web:

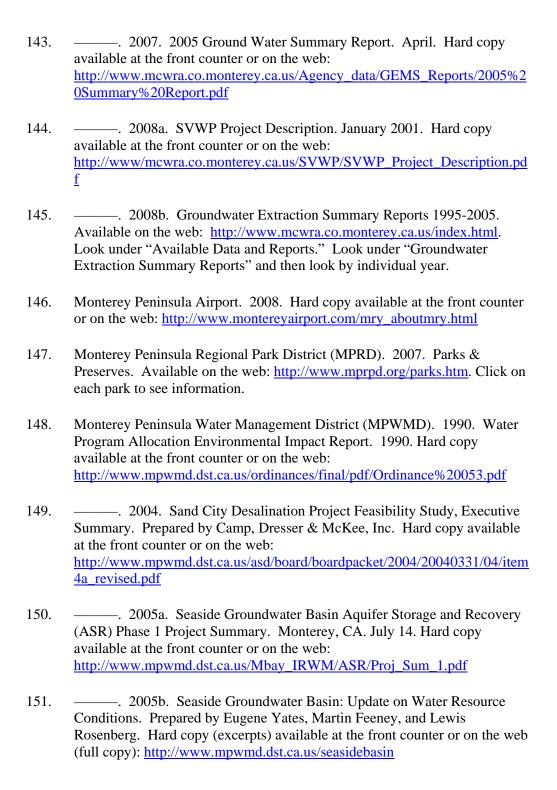
 http://www.co.monterey.ca.us/SHERIFF/patrol.htm
- 138. Monterey County Vintners and Growers Association. 2008a. Monterey County Appellations Webpage. Hard copy available at the front counter or on the web: http://www.montereywines.org/wine_country_avamap.html
- 139. ——. 2008b. Monterey County AVA (Viticultural Area). AVA detailed maps available on the web:

 http://www.montereywines.org/wine_country_avamap.html
- 140. Monterey County Water Resources Agency (MCWRA). 2001a. Draft Environmental Impact Report/Environmental Impact Statement for the Salinas Valley Water Project. June 2001. Hard copy available at the front counter or on the web:

 http://www.mcwra.co.monterey.ca.us/SVWP/DEIR_EIS_2001/index.htm
- 141. ——. 2001b. Hydrogeologic Investigation of the Salinas Valley Basin in the Vicinity of Fort Ord and Marina, Salinas Valley, California. Final Report. Prepared by Harding ESE. Available on web: www.mcwra.co.monterey.ca.us Pull down menu for "Available Data and Reports", open menu for "Hydrogeologic Reports" and then look for title of Document. The document can also be accessed at the following web address: http://www.mcwra.co.monterey.ca.us/Agency_data/Hydrogeologic%20Reports/Salinas%20Basin%20Ft%20Ord%20Marina/SV_BASIN_FT_ORD_MA
- 142. ——. 2003. Monterey County Floodplain Management Plan. CD ROM available at the front counter or on the web:

 http://www.mcwra.co.monterey.ca.us/Floodplain%20Management/Documents/Floodplain%20Management%20Plan%202003.pdf

RIN.HTM



- 152. ——. 2006. Executive Summary for the Carmel River Dam and Reservoir Project Draft Supplemental Environmental Impact Report. Hard copy available at the front counter or on the web:

 http://www.mpwmd.dst.ca.us/seir/execsum.htm
- 153. 2007. Monterey Peninsula, Carmel Bay, and South Monterey Bay Integrated Regional Water Management Plan. Monterey, California. November 2007. Hard Copy (Excerpts used for the EIR) available at the front counter or on the web (full copy):

 http://www.mpwmd.dst.ca.us/Mbay_IRWM/MontereyPeninsulaIRWMP20071119.pdf
- 154. Monterey Regional Water Pollution Control Agency (MRWPCA). 2006. Profile of agency on web page. Available on the web: http://www.mrwpca.org
- 155. Monterey-Salinas Transit (MST). 2006a. Designing for Transit: A Manual for Integrating Public Transit and Land Use in Monterey County. CD ROM available at the front counter or on the web:

 http://www.mst.org/news/items/DesigningForTransit-web.pdf
- 156. _____. 2006b. Peninsula Area Service Study Final Report of Findings. CD ROM available at the front counter or on the web: http://www.mst.org/news/items/Final%20PASS%20Report.pdf
- 157. Moyle, Peter B. 2002. Moyle, P.B., 2002, Inland fishes of California (2d ed.): Berkeley, University of California Press, 502 p. Hard copy (excerpt used for DEIR) available at the front counter.
- 158. NatureServe. 2008. NatureServe Conservation Standard. Hard copy available at the front counter or on the web: http://www.natureserve.org/explorer/ranking.htm#interpret
- 159. Pajaro River Watershed Flood Prevention Agency. 2002. Phase 1 Final Report for the Pajaro River Watershed Study. Hard copy available at the front counter or on the web:

 http://www.pajaroriverwatershed.org/pages/pajaro2002.htm
- 160. ——. 2008. Pajaro River Watershed Study website. Hard copy available at the front counter or on the web:

 http://www.pajaroriverwatershed.org/pages/study.htm

- 161. Pajaro Valley Water Management Agency (PVWMA). 2001. Pajaro Valley Water Management Agency Revised Basin Management Plan EIR SCH# 2000062030. Available on the web: http://www.pvwma.dst.ca.us/basin management plan/bmp documents.shtml 162. —. 2002. Revised Basin Management Plan. Hard copy (excerpts used for the EIR) available at the front counter or on the web: http://www.pvwma.dst.ca.us/basin management plan/bmp documents.shtml —. 2008a. Information page for the Watsonville Area Water Recycling 163. Project. Hard copy available at the front counter or on the web: http://www.pvwma.dst.ca.us/project_planning/projects_recycling.shtml —. 2008b. Import Pipeline and the IRWMP Grant Process website. 164. Hard copy available at the front counter or on the web: http://www.pvwma.dst.ca.us/project_planning/projects_import_pipeline.shtm
- 165. ——. 2008c. Coastal Distribution System 2006-2007 website. Hard copy available at the front counter or on the web: http://www.pvwma.dst.ca.us/project_planning/projects_cds_06-07.shtml
- 166. Pajaro Valley Water Management Agency, San Benito County Water District, Santa Clara Valley Water District. 2007. Pajaro River Watershed Integrated Regional Water Management Plan—IRWMP (2007). May 2007. Santa Clara, CA. CD ROM available at the front counter or on the web: http://www.pajaroriverwatershed.org/pages/pajaro2007
- 167. Perrazo, P R. 2007. Stone Quarries and Beyond: Monterey County. Hard copy available at the front counter or on the web:

 http://quarriesandbeyond.org/states/ca/quarry_photo/ca-monterey_photos.html#quarries_list
- 168. RBF Consulting. 2008. Proponent's Environmental Assessment for the Coastal Water Project. Prepared for California Public Utilities Commission. July. CD ROM available at the front counter.
- 169. Remsen, J. V., Jr. 1978. Bird species of special concern in California. Calif. Dept. Fish & Game, Wildlife Mgt. Branch Admin. Rpt. 78-1. Hard copy available at the front counter.

- 170. Resource Conservation District of Monterey County. 2008. NOTE: Same as Citation 136). Hard copy available at the front counter or on the web:

 http://www.rcdmonterey.org/Growers_Ranchers_Landowners/permit_services.html
- 171. Ricketts, T. H., E. Dinerstein, D. M. Olson, C. J. Loucks, W. M, Eichbaum, D. A Della sala, K. C. Kavanagh, P. Hedao, P. T. Hurley, K. M, Carney, R. A. Abell, and S. Walters. 1999. A Conservation Assessment of the Terrestrial Ecoregions of North America. Volume I—The United States and Canada. Island Press. Washington, D.C. Available on the web:

 http://books.google.com/books?hl=en&id=DRl_RhheUhQC&dq=A+Conservation+Assessment+of+the+Terrestrial+Ecoregions+of+North+America+Volume+1&printsec=frontcover&source=web&ots=WLWQkl11S5&sig=O-sEJVc9aOwi8cDnNs95SSk3jW8&sa=X&oi=book_result&resnum=5&ct=result
- 172. RMC. 2008. Monterey Regional Water Supply Program: EIR Project Description Proposed Alternative to a Desalination Facility at Moss Landing. Monterey, California. June 4, 2008. Hard copy available at the front counter or on the web:

 http://www.waterrights.ca.gov/Hearings/docs/caw/exhibits/pcl_3.pdf
- 173. San Francisco Baykeeper. 2008a. Saving the Delta Smelt. Hard copy available at the front counter or on the web: www.baykeeper.org/work/deltasmelt.html
- 174. ——. 2008b. Saving California's Salmon. Hard copy available at the front counter or on the web: www.baykeeper.org/work/salmon.html
- 175. San Joaquin Valley Air Pollution Control District (SJVUAPCD). 2007. 2007. Ozone Plan, Appendix K. Fresno, California. April 30, 2007. CD ROM available at the front counter or on the web:

 http://www.valleyair.org/Air Quality Plans/AQ Final Adopted Ozone2007
 http://www.valleyair.org/Air Quality Plans/AQ Final Adopted Ozone2007
 http://www.valleyair.org/Air Quality Plans/AQ Final Adopted Ozone2007
 http://www.valleyair.org/Air Quality Plans/AQ Final Adopted Ozone2007
 http://www.valleyair.org/Air Quality Plans/AQ Final Adopted Ozone2007
 http://www.valleyair.org/Air Quality Plans/AQ Final Adopted Ozone2007
 http://www.valleyair.org/Air Quality Plans/AQ Final Adopted Ozone2007
 http://www.valleyair.org/Air Quality Plans/AD Final Adopted Ozone2007
 http://www.valleyair.org/Air Quality Plans/AD Final Adopted Ozone2007
 <a href="http://www.valleyair.org/Air Quality Plans/AD Final Adopted Displayair.org/Air Quality Plans/AD Final Adopte
- 176. ——. 2008. "Rule 4694 Wine Fermentation and Storage Tanks." Hard copy available at the front counter or on the web:

 http://www.valleyair.org/rules/currntrules/r4694.pdf

- 177. Santa Barbara County Air Pollution Control District (SBCAPCD). 2008. Annual Winery Emissions Spreadsheet. Hard copy available at the front counter or on the web:: http://www.sbcapcd.org/eng/winery/winery.htm
- 178. State of California. 2005. Executive Order #S-3-05 by the Governor of the State of California. June. Hard copy available at the front counter or on the web: http://gov.ca.gov/index.php/executive-order/1861
- 179. State of California. 2006. Assembly Bill 32, The California Climate Solutions Act of 2006 (Health and Safety Code §38500 et seq.). September. Hard copy available at the front counter or on the web:

 http://www.leginfo.ca.gov/pub/05-06/bill/asm/ab_0001-0050/ab_32_bill_20060927_chaptered.html
- 180. Steele, Joanne. Employee. Volcanic Legacy Information Center, CA. November 3, 2003—email. Hard copy available at the front counter.
- 181. The Climate Impacts Group, King County, Washington, and ICLEI Local Governments for Sustainability. 2007. Preparing for Climate Change: A Guidebook for Local, Regional, and State Governments. Written by Center for Science in the Earth System (The Climate Impacts Group) Joint Institute for the Study of the Atmosphere and Ocean University of Washington and King County, Washington in association with ICLEI Local Governments for Sustainability. September. Available on the web: http://cses.washington.edu/cig/fpt/guidebook.shtml
- 183. Transportation Agency of Monterey County (TAMC). 2008. Regional Impact Fee Nexus Study Update. March 26, 2008. Hard copy and CD Romavailable at the front counter, or on the web:

 http://www.tamcmonterey.org/programs/devimpfee/pdf/2008-0326_TAMC_Nexus_Study_Update.pdf
- 184. _____. 2005a. Monterey County Regional Transportation Plan. CD ROM available at the front counter or on the web:

 http://www.tamcmonterey.org/programs/rtp/pdf/2005 rtp/Final Approved R

 TP_folder/Final-Approved_RTP_Linked.pdf

- 185. _____. 2005b. General Bikeways Plan. CD ROM available at the front counter or on the web:

 http://www.tamcmonterey.org/programs/bikeped/pdf/TAMC_BikewaysPlan
 2005.pdf
- 186. Transportation Research Board. 2000. Highway Capacity Manual 2000, National Research Council. TRB Publishing. Hard copy (excerpt used in EIR) at the front counter.
- 187. U.S. Army Corps of Engineers (USACE) Environmental Laboratory. 1987. Corps of Engineers Wetlands Delineation Manual. Wetlands Research program Technical Report Y-87-1. U.S. Army Corps of Engineers, Washington, D.C. Available on the web: http://el.erdc.usace.army.mil/wetlands/pdfs/wlman87.pdf
- 188. U.S. Bureau of Land Management (BLM). 1980. Visual resource management program. (Stock No. 024-001-00116-6.) Washington, DC: U.S. Government Printing Office.). CD ROM available at the front counter.
- 189. U.S. Census Bureau. 1970, 1980, 1990, 2000 Census. Available on the web: http://census.gov. (To access the United States Census Bureau and census data in searchable format, type the web address into the address bar of your web browser. The web address is: http://www.census.gov/. Follow the links from the home page (e.g., Data Tools) to access census data).
- 190. ——. 2006. 2006 American Community Survey. Table C08301. Means of Transportation to Work Universe: Workers 16 Years and Over. Hard copy available at the front counter or on the web:

 http://factfinder.census.gov/servlet/DTTable? bm=y&-state=dt&-context=dt&-ds_name=ACS_2006_EST_G00_&-geoSkip=0&-CONTEXT=dt&-mt_name=ACS_2006_EST_G2000_B08301&-tree_id=306&-skip=0&-redoLog=false&-geo_id=05000US06053&-geo_id=NBSP&-search_results=01000US&-showChild=Y&-format=&-lang=en&-toggle=ACS_2006_EST_G2000_B08301
- 191. U.S. Department of Agriculture (USDA). 2005. Land Management Plan: Part 2 Los Padres National Forest Strategy. Forest Service, Pacific Southwest Region. R5-MB-078. CD ROM available at the front counter.
- 192. ——. 1994–2004. Summary of County Agricultural Commissioner's Reports 1994, 1995, 1996, 1997, 1998, 1999, 2000, 2001, 2002, 2003, and 2004. Available on the web:

 http://www.nass.usda.gov/Statistics_by_State/California/Publications/AgCo

- mm/indexcac.asp. Link to individual yearly summary reports is on the web page. Click on the individual years to access reports.
- 193. U.S. Department of Agriculture Soil Conservation Service. 1978. University of California Agricultural Experiment Station. Soil Survey of Monterey County. Available on the web: http://soildatamart.nrcs.usda.gov/manuscripts/CA053/0/monterey.pdf
- 194. U.S. Energy Information Administration (USEIA), Office of Oil and Gas. 2006. Table B1. Top 100 U.S. Fields as Ranked by Liquids Proved Reserves. Hard copy available at the front counter or on the web:

 www.eia.doe.gov/pub/oil_gas/natural_gas/data_publications/crude_oil_natural_gas_reserves/current/xls/appb.xls
- 195. U.S. Environmental Protection Agency (USEPA). 1995. Compilation of Air Pollutant Emission Factors AP-42, Volume 1, Section 9.12.2 Wines and Brandy. Research Triangle Park, NC. October. Hard copy (excerpts on wine processing emissions) available at the front counter or on the web (full document): http://www.epa.gov/ttn/chief/ap42/
- 196. ——. 2001. AirCHIEF. Version 9.0. (EPA 454/C-01-003) Research Triangle Park, NC: United States Environmental Protection Agency: Office of Air Quality Planning and Standards: Emissions, Monitoring, and Analysis Group: Emission Factor and Inventory Group. CD ROM available at the front counter. Version 12.0 is on CDROM.
- 197b. _____. 2008b. USFWS Species List for Monterey County. Hard copy available at the front counter.
- 198. _____. 2006. Comment Letter on the Draft 2006 Monterey County General Plan Environmental Impact Report. October 19. CD ROM available at the front counter (Final EIR for the 2006 General Plan, see reference 125).

- U.S. Forest Service (USFS). 1995. Landscape aesthetics: A handbook for scenery management. (Agriculture Handbook Number 701). Excerpts. Hard copy available at the front counter.
- 200. ——. 2008a. Los Padres National Forest Forest Plan. Hard copy (excerpts used in EIR) available at the front counter or on the web (full document) at: http://www.fs.fed.us/r5/lospadres/projects/lmp/
- 201. ——. 2008b. Los Padres National Forest-Wilderness Areas. Hard copy available at the front counter or on the web: http://www.fs.fed.us/r5/lospadres/recreation/wilderness/
- 202. U.S. Geological Survey (USGS). 1989. The Severity of an Earthquake, USGS General Interest Publication. Hard copy available at the front counter or on the web: http://pubs.usgs.gov/gip/earthq4/severitygip.html (U.S. Government Printing Office Number 1989-288-913)
- 203. ——2005. Groundwater Quality Data in the Monterey Bay and Salinas Valley Basins, California, 2005—Results from the California GAMA Program. Data Series 258. Prepared by Justin Kulopngoski and Kenneth Belitz, in cooperation with the State Water Resources Control Board. Available on the web: http://pubs.usgs.gov/ds/2007/258/index.html
- 204. ——. 2006. Historic United States Earthquakes, California. Hard copy available at the front counter or on the web: http://earthquake.usgs.gov/regional/states/historical_state.php#california
- 205. Urban Land Institute (ULI). 2008. Growing Cooler: The Evidence on Urban Development and Climate Change. Washington, DC. Hard copy (excerpts used in EIR) available at the front counter
- 206. West Yost Associates. 2005. Technical Memo No. 3. Prepared for the Napa County 2050 Napa Valley Water Resources Study as part of the Napa County General Plan Update. October 19. 2005. Hard copy available at the front counter or on the web:

 http://www.napawatersheds.org/docs.php?oid=13166&ogid=10610
- 207. Westerling, A., and B. Bryant. 2006. Climate change and wildfire in and around California: Fire modeling and loss modeling. Hard copy available at the front counter or on the web:

 http://www.energy.ca.gov/2005publications/CEC-500-2005-190/CEC-500-2005-190-SD.PDF

- 208. Williams, D. F. 1986. Mammalian Species of Special Concern in California. California Department of Fish and Game. CD ROM available at the front counter or on the web:

 http://esrp.csustan.edu/resources/publications/pdf/mammalian_scc_ca_esrp5.pdf
- 209. Zeiner, D. C., W. F. Laudenslayer, Jr., and K. E. Mayer. 1988. California's wildlife. Volume I. Amphibians and reptiles. California Statewide Wildlife Habitat Relationships System, California Department of Fish and Game, Sacramento, California. Available on the web: http://www.dfg.ca.gov/biogeodata/cwhr/cawildlife.aspx. Type in the particular amphibian or reptile species of interest to access information about that species.
- 210. Zeiner, D. C., W. F. Laudenslayer, Jr., K. E. Mayer, and M. White (eds). 1990a. California's Wildlife. Volume 2. Birds. State of California, Department of Fish and Game. Sacramento, California. 731pp. CD ROM available at the front counter or on the web: http://www.dfg.ca.gov/biogeodata/cwhr/cawildlife.aspx. Type in the particular bird species of interest to access information about that species.
- 211. ——. 1990b. California's Wildlife, Volume III Mammals. California Statewide Wildlife Habitat Relationships System. Available on the web: http://www.dfg.ca.gov/biogeodata/cwhr/cawildlife.aspx. Type in the particular mammal species of interest to access information about that species.