#### MONTEREY COUNTY WATER RESOURCES AGENCY BOARD OF DIRECTORS RESERVOIR OPERATIONS ADVISORY COMMITTEE

#### **COMMITTEE MEMBERS**

Richard Ortiz, Chair Ken Ekelund Glen Dupree John Baillie Benny Jefferson Jon Anthony Eric Morgan Bill Lipe Nathan Merkle Ron Munds Don Bullard Kevin Piearcy Matthew Simis

TIME: 1:30 p.m.

DATE: Thursday, September 27, 2018

**PLACE:** Monterey County Water Resources Agency

Saffron Conference Room (1st Floor) 1441 Schilling Place, South Building

Salinas, CA 93901

### <u>AGENDA</u>

#### 1. Call to Order

#### 2. Public Comment

(Limited to three (3) minutes per speaker on matters within the jurisdiction of the Agency not listed on this agenda. The public will have the opportunity to ask questions and make statements on agenda items as the Committee considers them.)

## 3. Approve the Minutes of the Reservoir Operations Advisory Committee Meeting held on August 30, 2018

The Committee will consider approval of the minutes of the above-mentioned meeting (Attachment 1).

#### 4. Review the status of both reservoirs and current releases.

Staff will present a summary of current conditions at both reservoirs, provide a synopsis of release changes that have occurred since the last meeting (Attachments 2, 2a, and 3).

#### 5. Review the release schedule for 2018.

Staff will review the release schedule for 2018 (Attachment 4).

## 6. Report regarding the National Marine Fisheries Service (NMFS) proposal to make winter reservoir releases for improving steelhead migration conditions

Staff will provide an update on the proposal from NFMS to make winter reservoir releases for improving steelhead migration conditions as part of the ongoing re-initiation process of the Biological Opinion for the Salinas Valley Water Project.

#### 7. Report regarding Operations and Maintenance activities at the Reservoirs

Staff will present a verbal report discussing the Operations and Maintenance activities at both reservoirs over the last month.

#### 8. Report regarding Interlake Tunnel Project

Staff will present a verbal report discussing activities related to the Interlake Tunnel Project.

#### 9. Status reports on:

- A. Lake recreation by Concessionaire and Parks Department
- **B.** Easements and Agency Leases
- C. Quagga / Zebra Mussel Plan
- D. San Luis Obispo County Activities
- E. National Marine Fisheries Service
- F. Salinas River Stream Maintenance Program

#### 10. Set next meeting date and discuss future Agenda items

The Committee will discuss and determine details for its next meeting.

#### 11. Adjournment

#### MONTEREY COUNTY WATER RESOURCES AGENCY BOARD OF DIRECTORS RESERVOIR OPERATIONS ADVISORY COMMITTEE

Richard Ortiz, Chair
Ken Ekelund
Glen Dupree
John Baillie
Ron Munds
Jon Anthony
Kevin Piearcy
Eric Morgan
Bill Lipe
Nathan Merkle
Don Bullard
Matthew Simis

Benny Jefferson

**TIME:** 1:30 p.m.

**DATE:** Thursday, August 30, 2018

**PLACE:** 1441 Schilling Place, Saffron Room (1<sup>st</sup> Floor)

Salinas, CA 93901

#### **MINUTES**

1. Call to Order at 1:30 p.m. A quorum was established.

Members present: Ortiz, Ekelund, Baillie, Jefferson, Morgan, Lipe, Ogren (via

telephone for Munds), Capps (for Bullard), Piearcy and Simis

Members absent: Dupree, Anthony and Merkle

2. Public Comment: None

3. Approve the Minutes of the Reservoir Operations Advisory Committee Meeting held on July 26, 2018

Committee Action: On Motion and Second by Baillie and Jefferson respectively, the Committee approved the Minutes of the Reservoir Operations Committee meeting held on July 26, 2018.

4. Review the status of both reservoirs and current releases, and the release schedule for 2018.

Jason Demers, Hydrologist, reported on current releases at both reservoirs.

5. Review the release schedule for 2018.

Germán Criollo, Associate Hydrologist, presented the 2018 release schedule.

Public Comment: Jeff Taylor, Nancy Isakson

6. Report regarding the update of the Operation Policy Manual for San Antonio Dam

Germán Criollo, reported on this item.

#### 7. Report regarding Operations and Maintenance activities at the Reservoirs

Brent Buche, Deputy General Manager, reported on this item.

#### 8. Report regarding Interlake Tunnel Project

David Chardavoyne, General Manager, reported via telephone on the Interlake Tunnel Project.

Public Comment: Nancy Isakson, Jeff Taylor

#### 9. Status reports on:

#### A. Lake recreation by Concessionaire and Parks Department

None

#### **B.** Easements and Agency Leases

Brent Buche reported on this item

#### C. Quagga / Zebra Mussel Plan

None

#### D. San Luis Obispo County Activities

Jill Ogren reported on this item.

#### **E.** National Marine Fisheries Service

Bill Stephens reported on this item.

#### F. Salinas River Stream Maintenance Program

Shaunna Murray, Associate Water Resources Engineer, reported on this item.

Public Comment: Jeff Taylor

#### 10. Set next meeting date and discuss future Agenda items

The next meeting is scheduled for September 27, 2018 at 1:30 p.m. Schedule Dam Tour for the October meeting.

#### 11. The meeting adjourned at 2:50 p.m.

**Submitted by: Alice Henault** 

Reservoir Release Update

#### RECOMMENDATION:

None – item presented for informational purposes.

#### **SUMMARY/DISCUSSION**:

The Reservoir Operations Advisory Committee receives monthly updates on the status of Agency reservoirs.

**RESERVOIR ELEVATION / STORAGE**: As of September 20, 2018, San Antonio Reservoir is at an elevation of approximately 685.2 feet mean sea level (msl), 42,500 acre-feet of storage. Nacimiento Reservoir is at elevation 712.05 feet msl, 53,738 acre-feet of storage. San Antonio Reservoir is currently at 13% of storage capacity and Nacimiento Reservoir is at 14% of capacity.

**RESERVOIR RELEASES:** Due to low water levels in both reservoirs and decreasing demand for water at the Salinas River Diversion Facility, the Agency ceased making conservation releases in September. Releases were stepped down between Wednesday September 12<sup>th</sup> and Friday September 14<sup>th</sup> to minimum fisheries flows of 60 cfs from Nacimiento and 10 cfs from San Antonio. On September 18<sup>th</sup> a valve malfunction at San Antonio Reservoir restricted releases to a bypass outlet at the current rate of 3 cfs.

Minor fluctuations in release rates are not presented in this report but are documented in the Salinas Valley Water Project Annual Flow Reports.

Releases as of September 20, 2018:

Nacimiento Reservoir: 60 cfsSan Antonio Reservoir: 3 cfs

Total releases from both reservoirs to the Salinas River are approximately 63 cfs. The following "provisional" flows have been recorded by the USGS:

Salinas River near Bradley: 128 cfs (decreasing)
Salinas River at Soledad: 44 cfs (decreasing)

Salinas River near Chualar: 0 cfs
 Salinas River near Spreckels: 0 cfs

#### OTHER AGENCY INVOLVEMENT:

None

#### FINANCING:

None


Prepared by: Germán Criollo, Associate Hydrologist, (831) 755-4860

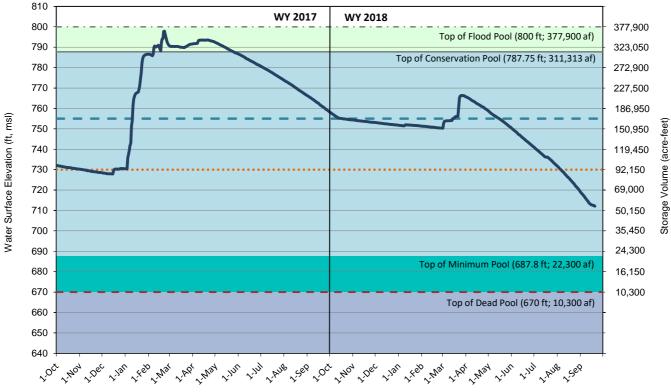
Jason Demers, Hydrologist, (831) 755-4860

# Synopsis of Reservoir Release Changes from August 1, 2018 to September 20, 2018

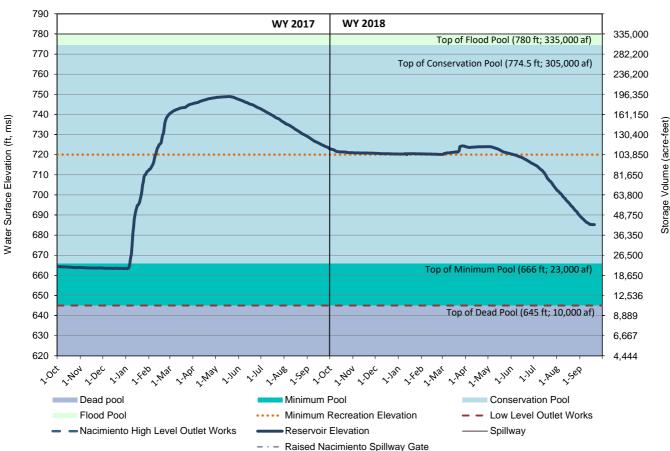
	San An			Nacimi		
	Reser		<del></del> ↓	Reserv		
Date	Starting	Ending		Starting	Ending	Total
	Flow	Flow	Į Ļ	Flow	Flow	Releases
August 13, 2018	335	300	Į L	415	440	740
August 17, 2018	300	320	ļ L	440	450	770
August 28, 2018	320	295	ļ L	450	450	745
August 31, 2018	295	250		450	450	700
September 5, 2018	250	225		450	440	665
September 7, 2018	225	185		440	440	625
September 11, 2018	185	185		440	430	615
September 12, 2018	185	185		430	330	515
September 13, 2018	185	35		330	240	275
September 14, 2018	35	10		240	60	70
September 18, 2018	10	3		60	60	63
			1			
			1			
			1			
			1			
			1			
			1			
			1			
			┧┟			
			┧┟			
			┧┟			
			{			
			1			
			{			
			-			
			{			
			J L			

#### **Reservoir Elevation and Storage**





#### San Antonio Reservoir



#### **MONTEREY COUNTY WATER RESOURCES AGENCY**

#### Preliminary - Estimated Elevation/Storage/NWP Diversions after September 1st

9/20/2018

RESERVOIR RELEASE SCHEDULE FOR 2018														
_			NACIMIENTO							SAN ANTONIO				
	Combined	Combined	Evap.	Reservoir	Reservoir	NWP	NWP	Storage	Elev.	Evap.	Reservoir	Reservoir	Storage	Elev.
	Releases	Releases	Losses	Releases	Releases	Orders	Diversions			Losses	Releases	Releases		
	(cfs)*	(ac-ft)	(ac-ft)**	(cfs)*	(ac-ft)	(ac-ft)	(ac-ft)	(ac-ft)	(ft)	(ac-ft)**	(cfs)*	(ac-ft)	(ac-ft)	(ft)
1/1/2018								156,988	751.8				104,585	720.3
	70	4,304	393	60	3,689	484	275			254	10	615		
2/1/2018								155,435	751.3				104,708	720.4
0/4/0040	70	3,888	507	60	3,332	701	345	454.005	750.0	311	10	555	404.005	700.4
3/1/2018	000	4.4.000	0.14	400		070	<b>50</b> 4	151,985	750.3	404		4.000	104,095	720.1
	233	14,303	641	162	9,977	972	504			461	70	4,326		
4/1/2018								209,250	765.7				113,645	723.9
=///00/10	534	31,770	1,086	487	28,993	947	539	404.0==		853	47	2,777	440 ===	
5/1/2018	504	05.000	4.045	400	00.007	4 004	0.40	181,975	758.7	4 000	4.45	0.000	113,773	724.0
6/4/2040	584	35,923	1,315	439	26,997	1,661	646	454.040	750.0	1,080	145	8,926	404 505	700.0
6/1/2018	608	26 202	1 771	422	25 111	2 400	714	151,813	750.3	1 111	186	11 000	104,585	720.3
7/1/2018	606	36,203	1,771	422	25,111	2,199	714	122,150	740.9	1,411	100	11,092	92,650	715.2
1/1/2016	755	46,424	1,713	371	22,798	2,235	1,091	122,130	740.9	1,314	384	23,625	92,030	713.2
8/1/2018	755	40,424	1,713	3/1	22,190	2,233	1,091	96,470	731.7	1,314	304	23,023	67,595	702.3
0/1/2010	755	46.422	1.372	436	26,779	1,985	1.114	30,470	131.1	930	319	19.643	07,333	102.3
9/1/2018	733	40,422	1,572	430	20,119	1,300	1,114	66,695	718.9	930	319	13,043	47,910	689.4
3/1/2010	320	19.018	1.025	224	13,315	1.899		00,033	7 10.3	675	96	5.703	47,310	003.4
10/1/2018	320	13,010	1,020	227	10,010	1,000		51,417	710.7	0/0	30	3,700	42,084	684.9
10/1/2010	70	4.304	654	60	3,689	1.674		01,417	7 10.7	458	10	615	42,004	004.0
11/1/2018	70	1,001	001	00	0,000	1,07 1		45,399	707.0	100	10	010	41,011	684.0
1,1,2010	70	4,165	310	60	3,570	1,024		.0,000		241	10	595	,	
12/1/2018		,			-,	, -		40,496	703.7				40,176	683.3
	70	4,304	180	60	3,689	450		-,		151	10	615	.,	
1/1/2019		,			,			36,176	700.6				39,410	682.7
TOTALS:		251,028	10,967		171,942	16,231	5,229			8,139		79,086		

<sup>\*</sup> Mean daily flow for the month in cubic feet per second.

- NOTES: 1. Nacimiento Reservoir storage capacity 377,900 acre feet.
  - 2. San Antonio Reservoir storage capacity 335,000 acre feet.
  - 3. Reservoir Operations Committee may make release considerations for fish spawn and holiday periods to benefit recreation.
  - 4. Shaded areas represent periods when elevations could be influenced by inflow/runoff; releases may include flood control releases.
  - 5. Preliminary Schedule assumes no inflow to reservoirs after June 1st.
  - 6. "NWP Diversions" are San Luis Obispo County Nacimiento Water Project conveyance facilities diversions. Max. allowable diversions for water year (Oct. 1 Sept. 30) are 15,750 ac-ft.
  - 7. NACIMIENTO "NWP Diversions" do not include lakeside water use which is estimated at approximately 1,750 acre feet per year.

<sup>\*\*</sup> Future Evap. Losses estimated from long term pan evaporation data at Nacimiento and San Antonio Reservoirs and replaced with calculated values once available.